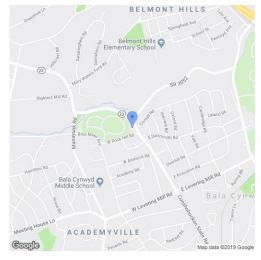
Parcel Agent 360 Property Report

732 Conshohocken State Rd, Bala Cynwyd, Lower Merion Twp Tax ID 40-00-57296-003 PA 19004-2529

Public Records





Summary Information

Owner: Peter S & Ellen L Bodenheimer

Owner Address: 41 Kynlyn Rd
Owner City State: Wayne Pa
Owner Zip+4: 19087-2849
No Mail(P): Yes

No Mail(P): Yes Owner Carrier Rt: C016 Property Class: Residential
Annual Tax: \$4,262
Settle Date: 10/23/06
Sale Amount: \$286,000
Book: 5625
Page: 551
Tax Record Updated: 02/13/19

Geographic Information

County: Montgomery, PA
Municipality: Lower Merion Twp
High Sch Dist: Lower Merion
Subdiv/Neighbrhd: Cynwyd

Tax ID: 40-00-57296-003

Tax Map: 004G Sub Lot Num: 2 Lot: 059
Grid: 8016A1
Census: 2046.004

Assessment & Tax Information

Tax Year: 2019
County Tax: \$401
Municipal Tax: \$485
School Tax (Est): \$3,376

Annual Tax (Est): \$4,262

Total Asmt: \$115,850 Taxable Total Asmt:\$115,850

Lot Characteristics

Frontage: 30.00 Sq Ft: 4,006 Zoning: R6 Acres: 0.0900 Traffic: Medium

Roads: Paved

Building Characteristics

1,600 Total Rooms: 6 Full Total SQFT: Basement Type: Twin/Semi-Det Bed Rooms: 2 **Public** Residential Type: Gas: 2.00 Full Baths: Water: **Public** Stories: 1 Total Units: Total Baths: 1.0 Sewer: Public 1 Abv Grd Fin SQFT: 1,600 Family Room: 0 Year Built: 1946 Fireplace Total: Exterior: Vinyl Heat Fuel: Gas

Cooling: Central Air Bldg Condition: Average

Codes & Descriptions

Land Use: 1101 Res: 1 Fam

MLS History

MLS Number	Category	Status	Status Date	Price
1003403591	RES	Closed	10/23/06	\$286,000
PAMC474480	RES	Canceled	06/16/05	\$308,000
PAMC213720	RES	Closed	07/29/03	\$211,000

Tax History

Annual Tax Amounts					Annual A	ssessment			
Year	County Mu	nicipal School	Annual	Land	Building	Ttl Taxable	Total Land	Total Bldg	Total Asmt
2019	\$401	\$485 \$3,376	\$4,262			\$115,850			\$115,850
2018	\$401	\$485 \$3,376	\$4,262			\$115,850			\$115,850
2017	\$401	\$485 \$3,298	\$4,184			\$115,850			\$115,850
2016	\$401	\$485 \$3,174	\$4,060			\$115,850			\$115,850
2015	\$365	\$485 \$3,039	\$3,890			\$115,850			\$115,850
2014	\$365								
2013	\$365	\$485 \$2,825	\$3,675			\$115,850			\$115,850
2012	\$365	\$485 \$2,721	\$3,571			\$115,850			\$115,850
2011	\$306	\$475 \$2,611	\$3,392			\$113,390			\$113,390
2010	\$306	\$429 \$2,527	\$3,262			\$113,390			\$113,390
2009	\$306	\$417 \$2,427	\$3,150			\$113,390			\$113,390
2008	\$306	\$409 \$2,277	\$2,992			\$113,390			\$113,390
2007	\$322	\$401 \$2,141	\$2,864			\$113,390			\$113,390
2006	\$328	\$393 \$2,049	\$2,770	\$50,840	\$62,550	\$113,390	\$50,840	\$62,550	\$113,390
2005	\$328	\$393 \$1,850	\$2,571	\$50,840	\$62,550	\$113,390	\$50,840	\$62,550	\$113,390
2004	\$322	\$379 \$1,754	\$2,455	\$50,840	\$62,550	\$113,390	\$50,840	\$62,550	\$113,390
2003	\$322	\$363 \$1,647	\$2,332	\$50,840	\$62,550	\$113,390	\$50,840	\$62,550	\$113,390
Sale	& Mortgage								

5625 Record Date: Book: Settle Date: 10/23/2006 551 Page: Sales Amt: \$286,000 Doc Num:

Sale Remarks:

Owner Names:Peter S & Ellen L Bodenheimer

Record Date: 11/22/2006 Book: 5625 Settle Date: 10/23/2006 Page: 551 Sales Amt: \$286,000 Doc Num: 144668

Sale Remarks:

Owner Names:Peter S & Ellen L Bodenheimer

Record Date: 09/11/2003 Book: 5472 Settle Date: 07/28/2003 Page: 1483

Sales Amt: \$211,000 Doc Num:

Sale Remarks:

Owner Names: Courtney D Lambeth

Record Date: 10/08/1986 Book: 4815 Settle Date: 09/29/1986 Page: 1593 Doc Num:

Sales Amt: \$91,500

Sale Remarks:

Owner Names: Jo Ann Klingberg

Lender Name: PHILA MTGE CORP Mort Rec Date: 10/08/1986

Mort Date: Term: 0

Mort Amt: \$82,350 Due Date: Remarks:

Mort Rec Date: 08/05/1998

Lender Name: MONEY STORE FINANCIAL CO

Mort Date: Term: 0 Mort Amt: \$90,100 Due Date:

Remarks:

0

Mort Rec Date: 06/15/1989 Lender Name: HOUSEHOLD REALTY CORP

Mort Date: Term:

Mort Amt: Due Date: \$15,000 Remarks:

Lender Name: STATE WIDE CAPITAL CORP Mort Rec Date: 04/25/1994

Mort Date: Term: 0

Mort Amt: \$100,000 Due Date: Remarks:

Flood Report

Flood Zone in Χ

Center of Parcel:

Flood Code Desc: Zone X-An area that is determined to be outside the 100- and 500-year floodplains.

42091C0388G Flood Zone Panel: Panel Date: 03/02/2016

SFHA Definition: Special Flood Hazard Area Out Out

(SFHA):

Within 250 feet of multiple flood zone:

History

732 Conshohocken State Rd, Bala Cynwyd, PA 19004

Lower Merion Twp - Montgomery County (10640)

Property History							
Source	Category	Status	Date	Price	Owner		
Public Recor	ds	Settle Date	10/23/2006	\$286,000	Peter S & Ellen L Bodenheimer		
Public Records		Settle Date	10/23/2006	\$286,000	Peter S & Ellen L Bodenheimer		
Public Records		Settle Date	07/28/2003	\$211,000	Courtney D Lambeth		
Public Records		Settle Date	09/29/1986	\$91,500	Jo Ann Klingberg		
MLS History Details							

Listing Info		Change Type	Effective Date	Price
MLS#:	1003403591	Final Closed Price	10/23/06	\$286,000
Prop. Type:		Closed	10/23/06	Ţ = 2 3 / 2 2 3
DOM / CDOM:	14 / 14	Pending	09/21/06	
		Active Under Contract	09/21/06	
Listing Office:	BHHS Fox & Roach-Wayne	New Listing	09/08/06	\$299,900

MLS#:	PAMC474480	Canceled	06/16/05	
Prop. Type:	Residential	Back On Market	05/31/05	
DOM / CDOM:	39 / 39	Active Under Contract	05/24/05	
DOM / CDOM:	Coldwall Bankon Brotonnad	Active	05/11/05	
Listing Office:	Coldwell Banker Preferred-	Coming Soon	05/07/05	
Listing Office.	<u>0Ct</u>	New Listing	05/06/05	\$308,000

MLS#:	PAMC213720	Final Closed Price	07/29/03	\$211,000
Prop. Type:	Residential	Closed	07/29/03	

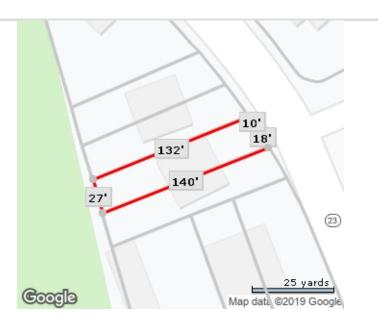
DOM / CDOM: 5 / 5 Pending 03/20/03

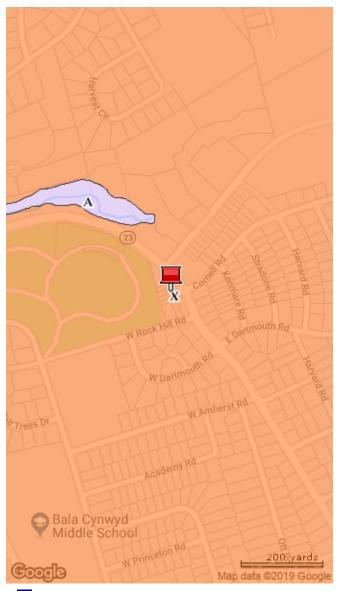
RE/MAX Eastern-Fox New Listing 03/16/03 \$209,900

Listing Office: Chase*

Maps







- Coastal 100-Year Floodway
- Coastal 100-year Floodplain
- 100-year Floodway 100-year Floodplain
- Undetermined
- 500-year Floodplain incl. levee protected area
- Out of Special Flood Hazard Area

The data on this report is compiled by BRIGHT from various public and private sources. The data on this is not a legal flood determination. Errors may exist in any field on this report, including owner's name, tax amounts, mortgage history, and property characteristics. Verify the accuracy of all data with the county or municipality.

© BRIGHT MLS - All information, regardless of source, should be verified by personal inspection by and/or with the appropriate professional(s). The information is not guaranteed. Measurements are solely for the purpose of marketing, may not be exact, and should not be relied upon for loan, valuation, or other purposes. Copyright 2019. Created: 05/17/2019 08:28 AM